

UPCOMING MEETINGS & EVENTS ...

- ✓ <u>Community Clean Up:</u> Saturday, June 26, 8:00 AM, Town-wide
- <u>Town Council Workshop Rental Property Inspection Program:</u> Tuesday, June 29, 6:00 PM, Town Hall, 39 The Circle
- ✓ End of Legislative Session: Wednesday, June 30, 11:59 PM
- ✓ **Town Offices Closed:** Monday, July 5, in observation of Independence Day
- ✓ <u>Town Council Meeting</u>: Wednesday, July 14, 6:45 PM Public Hearing, 7:00 PM Regular Meeting, Town Hall, 39 The Circle
- ✓ **Sussex County Association of Towns:** Summer break until September
- ✓ **Delaware League of Local Governments:** Cancelled until further notice

UPDATES FROM DEPARTMENTS ...

Finance

- As of June 24 the Town has collected:
 - \$1,511,046 (90%) of the annual property tax billing (\$1,680,003)
 - \$933,099 (99%) of the April quarterly utility billing (\$939,176)
- o Processed Payroll, Accounts Payable, Accounts Receivable
- Provided Tax and Utility Information for property settlements and stamped deeds
- Received readings back from the water department and currently working on finalizing the July billing
- Tested Live Stream process and procedures (Jamie Craddock, Kristen Dabrowski)
- Worked on FY21 audit requests from JUDS and uploaded to Suralink Professional Document Exchange
- Attended Water and Wastewater Asset Management Initiatives Project Meeting (Gene Dvornick, Laura Givens)

Police

- Weekly Code Enforcement statistics updated (copy attached)
- Weekly and Year to Date crime statistics (selected crimes) updated (copy attached)
- Weekly CrimeMapping Report (copy attached)
- o Part I, II, and III Offenses Crime Data (week and year to date) (copy attached)
- o Provided logistical support for Juneteenth Celebration
- o Departmental Press Releases issued as warranted

TOWN MANAGER'S WEEKLY REPORT



Planning

- Projects:
 - 211 West Market Street Site plan approved by engineer on June 22, pending copies for signature and stamp
- Past due in-town business licenses (36) forwarded to Code Enforcement on June 24
- o Draft Comprehensive Plan Annual Report forwarded to Town Manager on June 21
- Camping World (Dupont Blvd) Utility letter of recommendation for connection sent on June 23

Construction Coordinator

- Projects:
 - Georgetown East Gateway Resolved issue with fire hydrant relocation
- Pre-Construction Meetings:
 - Georgetown to Lewes Trail (Phase 8)
 - East Market Street Water Main Replacement
- Miss Utility Locate Summary (copy attached)

Public Works

- All water leak patches have been repaired
- Stop lines painted at Front and Pine Street
- Kimmytown intersections have been painted yellow
- Hydrant on US113 has been repaired back in service

Wastewater

- o Lagoon depths: Large Lagoon is 11.50 feet and Small Lagoon is 6.50 feet
- Pulled both pumps at the Health Unit pump station, removed debris and reinstalled
- Two employees took the Class F, Liquid Waste Exam both passed
- Farmer has all crop removed from the Town's 80-acre field most of the field sprayed with a herbicide for milkweed

TOWN MANAGER'S UPDATE

Reviewed engineer prepared correspondence regarding Camping World utility connections

TOWN MANAGER'S WEEKLY REPORT



- Provided local municipality with information regarding memorials placed in honor of Chad Spicer and Harvey Gregg
- Participated in CommUNITY Clean Up Planning Call
 - \checkmark Site plan finalized
 - ✓ Traffic control reviewed with Georgetown Police Department
 - ✓ Town will supply our 4 picnic tables
- Webinar training for Project Grey Fox (ARPA transparency) (Kristen Dabrowski, Gene Dvornick, Laura Givens, Olga Holm)
- Reviewed request from local property owner wishing to expand footprint into Town's right-of-way
- Worked with Staff to finalize documents for reply to Training with Passport regarding new handheld for parking ticket enforcement (Kristen Dabrowski, Gene Dvornick, Laura Givens, Elaine Reynolds)
- Finalized presentation for Rental Property Inspection Workshop
- Worked on drafting ordinance language relating to compliance timing for code enforcement actions
- Participated in Georgetown to Lewes Trail (Phase 8) Pre-construction Meeting (Gene Dvornick, Jeff Ward)
- Comprehensive Plan status:
- ✓ Awaiting PLUS review and response to our comments submitted to the State
- Followed up on several code enforcement issues
- ➢ Weekly COVID-19 data

	06/17/21	06/24/21		%
Reporting Item	<u>This Week</u>	<u>This Week</u>	Change	Change
Total Positive Cases	109,470	109,620	150	0.14%
New Castle County	64,897	64,976	79	0.12%
Kent County	18,192	18,215	23	0.13%
Sussex County	26,154	26,202	48	0.18%
Unknown	227	227	-	0.00%
Deaths	1,679	1,693	14	0.83%
Hospitalizations	26	27	1	3.85%
Vaccinations	971,051	987,343	16,292	1.68%







TOWN MANAGER'S WEEKLY REPORT











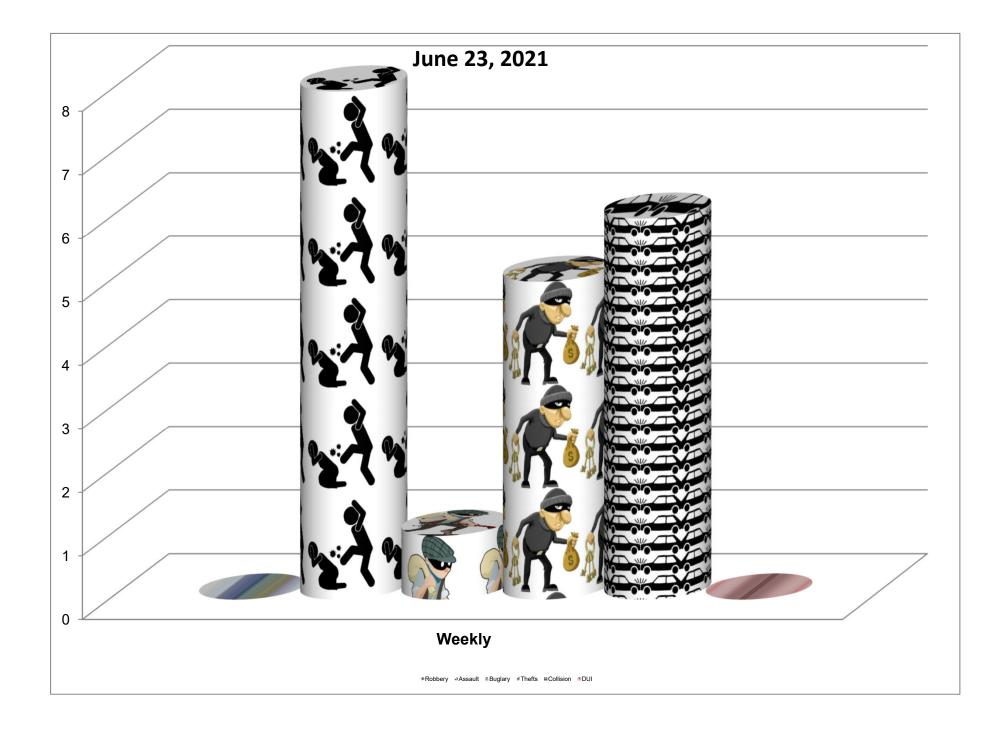



THIS REPORT AND ANY ATTACHMENTS ARE ONLY BEING SENT ELECTRONICALLY UNLESS OTHERWISE REQUESTED

In an effort to better inform Council, employees and the public about current Town activities and issues, the Town Manager issues the Town Manager's Weekly Report with highlights from department activities for the current week. The report is published online and distributed every Friday. If you have comments, questions or suggestions regarding the Town Manager's Weekly Report, please contact Town Manager.

Weekly Report 2021-06-25



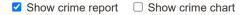


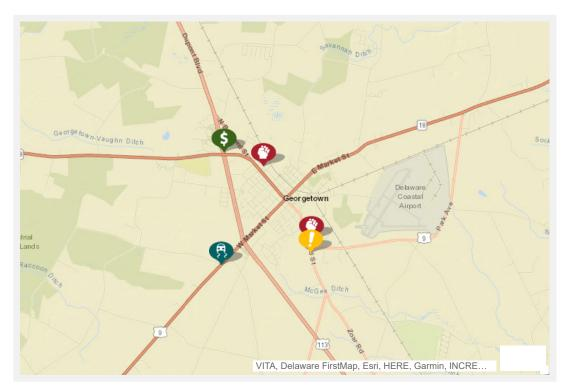


CrimeMapping.com Map

Friday, June 18, 2021 through Thursday, June 24, 2021

Showing crime types: Arson, Assault, Burglary, Disturbing the Peace, Drugs / Alcohol Violations, DUI, Fraud, Homicide, Motor Vehicle Theft, Robbery, Sex Crimes, Theft / Larceny, Vandalism, Vehicle Break-In / Theft, Weapons





Grab the bottom/right borders to resize the map or the handle in the bottom right corner.

All representations on this map are distributed and transmitted "AS IS" without warranties of any kind, either express or implied including without limitation, warranties of title or implied warranties of merchantability or fitness for a particular purpose. In no event shall CrimeMapping.COM become liable to users of these data for any loss or damages, consequential or otherwise, including but not limited to time, money, goodwill, arising from the use, operation or modification of the data. The visual presentation of data is being provided strictly as a courtesy, not as an obligation to its users.

Crime Report

Туре	Description	Incident #	Location	Agency	Date
\$	LARCENY/SHOPLIFTING	8121002603	20500 BLOCK N DUPONT BLVD	Georgetown Police	6/22/2021 10:53 AM
	PUBLIC PEACE/FREE TEXT/CRIMINAL NUISANCE	8121002583	400 BLOCK S BEDFORD ST	Georgetown Police	6/21/2021 10:40 AM
8	AGGRAVATED ASSAULT/NON- FAMILY STRONG- ARM/HANDS/FIST/FEET	8121002564	RACE SE ST & DOUGLAS ST	Georgetown Police	6/19/2021 11:51 PM
۲	OFFENSIVE TOUCHING/OTHER ASSAULTS/NON- AGGRAVATED	8121002562	000 BLOCK W HONEYSUCKLE CT	Georgetown Police	6/19/2021 7:20 PM
A	DRIVING UNDER THE INFLUENCE/LIQUOR		ON COUNTY SEAT HIGHWAY US9 97.03 FEET SOUTH WEST FROM ASBUR	Delaware State Police	6/19/2021 5:29 PM

CrimeMapping.com Map

Friday, January 1, 2021 through Thursday, June 24, 2021

Showing crime types: Arson, Assault, Burglary, Disturbing the Peace, Drugs / Alcohol Violations, DUI, Fraud, Homicide, Motor Vehicle Theft, Robbery, Sex Crimes, Theft / Larceny, Vandalism, Vehicle Break-In / Theft, Weapons

Show crime report Show crime chart



Grab the bottom/right borders to resize the map or the handle in the bottom right corner.

All representations on this map are distributed and transmitted "AS IS" without warranties of any kind, either express or implied including without limitation, warranties of title or implied warranties of merchantability or fitness for a particular purpose. In no event shall CrimeMapping.COM become liable to users of these data for any loss or damages, consequential or otherwise, including but not limited to time, money, goodwill, arising from the use, operation or modification of the data. The visual presentation of data is being provided strictly as a courtesy, not as an obligation to its users.

Crime Report

Туре	Description	Incident #	Location	Agency	Date
\$	LARCENY/SHOPLIFTING	8121002603	20500 BLOCK N DUPONT BLVD	Georgetown Police	6/22/2021 10:53 AM
	PUBLIC PEACE/FREE TEXT/CRIMINAL NUISANCE	8121002583	400 BLOCK S BEDFORD ST	Georgetown Police	6/21/2021 10:40 AM
(AGGRAVATED ASSAULT/NON-FAMILY STRONG-ARM/HANDS/FIST/FEET	8121002564	RACE SE ST & DOUGLAS ST	Georgetown Police	6/19/2021 11:51 PM
(*)	OFFENSIVE TOUCHING/OTHER ASSAULTS/NON-AGGRAVATED	8121002562	000 BLOCK W HONEYSUCKLE CT	Georgetown Police	6/19/2021 7:20 PM
A	DRIVING UNDER THE INFLUENCE/LIQUOR		ON COUNTY SEAT HIGHWAY US9 97.03 FEET SOUTH WEST FROM ASBUR	Delaware State Police	6/19/2021 5:29 PM
	DISORDERLY CONDUCT/UNRELATED TO LIQUOR	8121002526	000 BLOCK COLLEGE PARK DR	Georgetown Police	6/17/2021 10:50 PM
\$	LARCENY/FROM BUILDING	8121002511	000 BLOCK E COLLEGE PARK LA	Georgetown Police	6/17/2021 7:26 AM
\$	LARCENY/FROM ALL OTHER YARDS	8121002507	200 BLOCK NE W. MARKET ST	Georgetown Police	6/16/2021 6:09 PM
	HARASSING COMMUNICATION/PHONE/WIRE/MAIL ONLY	8121002504	100 BLOCK NE MARKET ST	Georgetown Police	6/16/2021 1:47 PM
٥	DAMAGE/BUSINESS PROPERTY	8121002482	1000 BLOCK DUNBARTON APTS	Georgetown Police	6/15/2021 12:42 PM
	DISORDERLY CONDUCT/UNRELATED TO LIQUOR	8121002474	WALTER E ST & NANCY ST	Georgetown Police	6/14/2021 8:13 PM
	DISORDERLY CONDUCT/UNRELATED TO LIQUOR	8121002469	000 BLOCK E COLLEGE PARK LA	Georgetown Police	6/14/2021 3:23 PM
=\$	THEFT/FALSE PRETENSE OR PROMISE	8121002450	000 BLOCK COLLEGE PARK DR	Georgetown Police	6/13/2021 1:13 PM
	DISORDERLY CONDUCT/UNRELATED TO LIQUOR	8121002434	000 BLOCK GEORGETOWN PLZ	Georgetown Police	6/12/2021 2:00 PM
€,	DRIVING UNDER THE INFLUENCE/LIQUOR		ON NORTHBOUND DUPONT BOULEVARD US113 813.94 FEET SOUTH EAST	Delaware State Police	6/12/2021 3:58 AM
€??	DRIVING UNDER THE INFLUENCE/LIQUOR		ON SAND HILL ROAD 0.51 MILES SOUTH FROM BRIARWOOD ROAD WI	Delaware State Police	6/12/2021 1:27 AM
€	DRIVING UNDER THE INFLUENCE/LIQUOR		ON E. MARKET STREET US9 258.07 FEET EAST FROM MURRAYS LANE	Delaware State Police	6/12/2021 1:01 AM
	DISORDERLY CONDUCT/UNRELATED TO LIQUOR	8121002404	20500 BLOCK DUPONT BLVD	Georgetown Police	6/10/2021 7:41 PM
Ê	DRIVING UNDER THE INFLUENCE/LIQUOR		ON PARK AVENUE US9TR 0.21 MILES WEST FROM PARK AVENUE US9TR	Delaware State Police	6/10/2021 6:42 AM
\$	LARCENY/SHOPLIFTING	8121002387	20500 BLOCK DUPONT BLVD	Georgetown Police	6/9/2021 6:04 PM
	DISORDERLY CONDUCT/UNRELATED TO LIQUOR	8121002381	000 BLOCK GEORGETOWN PLZ	Georgetown Police	6/9/2021 10:17 AM
	DISORDERLY CONDUCT/UNRELATED TO LIQUOR	8121002373	1700 BLOCK DUNBARTON APTS	Georgetown Police	6/9/2021 2:18 AM

Туре	Description	Incident #	Location	Agency	Date
A	DRIVING UNDER THE INFLUENCE/LIQUOR		ON LEWES-GEORGETOWN HIGHWAY US9 27.81 FEET SOUTH WEST FROM	Delaware State Police	6/8/2021 9:27 PM
\$	LARCENY/SHOPLIFTING	8121002370	000 BLOCK W COLLEGE PARK LA	Georgetown Police	6/8/2021 8:01 PM
٥	DAMAGE/PUBLIC PROPERTY	8121002367	22200 BLOCK DUPONT BLVD	Georgetown Police	6/8/2021 4:24 PM
\$	LARCENY/SHOPLIFTING	8121002365	000 BLOCK W COLLEGE PARK DR	Georgetown Police	6/8/2021 1:14 PM
	HARASSING COMMUNICATION/PHONE/WIRE/MAIL ONLY	8121002364	20900 BLOCK DUPONT BLVD	Georgetown Police	6/8/2021 12:49 PM
(*)	SIMPLE ASSAULT/NON- FAMILY/OTHER ASSAULTS/NON- AGGRAVATED	8121002358	DOUGLAS STREET ST & DOUGLAS ST	Georgetown Police	6/7/2021 8:54 PM
(E)	DRIVING UNDER THE INFLUENCE/DRUGS	8121002350	ON NORTHBOUND DUPONT BOULEVARD US113 718.55 FEET NORTH FROM	Georgetown Police	6/7/2021 1:52 PM
	DISTURBING THE PEACE/PUBLIC NUISANCE	8121002338	20500 BLOCK N DUPONT BLVD	Georgetown Police	6/6/2021 7:38 PM
٥	DAMAGE/PRIVATE PROPERTY		22500 BLOCK LEWES GEORGETOWN HWY	Delaware State Police	6/6/2021 4:45 PM
\$	LARCENY/SHOPLIFTING	8121002334	000 BLOCK W COLLEGE PARK LA	Georgetown Police	6/6/2021 1:26 PM
E \$	THEFT/FALSE PRETENSE OR PROMISE	8121002301	000 BLOCK E COLLEGE PARK LA	Georgetown Police	6/4/2021 2:36 PM
	DISORDERLY CONDUCT/UNRELATED TO LIQUOR	8121002300	000 BLOCK E COLLEGE PARK LA	Georgetown Police	6/4/2021 1:14 PM
	LARCENY/FROM VEHICLE/NOT ATTACHED	8121002294	SAVANNAH N RD & WAPLES DR	Georgetown Police	6/4/2021 4:42 AM
\$	THEFT OF SERVICES FROM BUILDING	8121002290	300 BLOCK N COLLEGE PARK DR	Georgetown Police	6/3/2021 10:59 PM
	HARASSING COMMUNICATION/PHONE/WIRE/MAIL ONLY	8121002289	000 BLOCK W JACQUELINE DR	Georgetown Police	6/3/2021 10:42 PM
	DISORDERLY CONDUCT/UNRELATED TO LIQUOR	8121002276	400 BLOCK BEDFORD ST	Georgetown Police	6/3/2021 2:33 PM
	DISTURBING THE PEACE/PUBLIC NUISANCE	8121002265	ADAMS SW ST & GARDINER AVE	Georgetown Police	6/2/2021 7:44 PM
	DISORDERLY CONDUCT/UNRELATED TO LIQUOR	8121002257	000 BLOCK NW KING ST	Georgetown Police	6/2/2021 1:37 PM
\$	LARCENY/SHOPLIFTING	8121002253	500 BLOCK COLLEGE PARK DR	Georgetown Police	6/2/2021 11:38 AM
8	BURGLARY/FORCED ENTRY/NONRESIDENCE		18500 BLOCK W SEASHORE HWY	Delaware State Police	6/2/2021 8:36 AM
\$	LARCENY/FROM ALL OTHER YARDS	8121002233	20600 BLOCK N SAVANNAH RD	Georgetown Police	6/1/2021 10:48 AM
(SIMPLE ASSAULT/NON- FAMILY/OTHER ASSAULTS/NON- AGGRAVATED		18700 BLOCK E SEASHORE HWY	Delaware State Police	6/1/2021 12:05 AM
٥	DAMAGE/PRIVATE PROPERTY	8121002227	200 BLOCK NE CEDAR ST	Georgetown Police	5/31/2021 9:14 PM
\$	LARCENY/SHOPLIFTING	8121002222	000 BLOCK E COLLEGE PARK LA	Georgetown Police	5/31/2021 12:43 PM

Туре	Description	Incident #	Location	Agency	Date
	VEHICLE THEFT	8121002221	300 BLOCK DUNBARTON APTS	Georgetown Police	5/31/2021 11:42 AM
	PUBLIC PEACE/FREE TEXT/CRIMINAL NUISANCE	8121002216	DOUGLAS ST & DOUGLAS ST	Georgetown Police	5/31/2021 2:52 AM
e	ROBBERY/GUN HIGHWAY,STREET,ALLEY	8121002201	NORTH ST & NORTH ST	Georgetown Police	5/30/2021 12:15 AM
٥	DAMAGE/PRIVATE PROPERTY	8121002191	000 BLOCK NW KIMMEY ST	Georgetown Police	5/29/2021 2:50 PM
	DISTURBING THE PEACE/PUBLIC NUISANCE	8121002180	000 BLOCK SW NORTH ST	Georgetown Police	5/28/2021 5:50 PM
=\$	FRAUD/FREE TEXT	8121002174	300 BLOCK SE RACE ST	Georgetown Police	5/28/2021 10:27 AM
B	DRIVING UNDER THE INFLUENCE/LIQUOR	8121002170	DUPONT N BLVD & BURGER KING RD	Georgetown Police	5/27/2021 10:21 PM
æ	BURGLARY/NO FORCED ENTRY/RESIDENCE	8121002157	400 BLOCK FRANKLIN ST	Georgetown Police	5/27/2021 11:45 AM
\$	LARCENY/FROM BUILDING		23000 BLOCK LEWES GEORGETOWN HWY	Delaware State Police	5/26/2021 9:56 AM
\$	LARCENY/SHOPLIFTING	8121002136	DUPONT N BLVD & BEDFORD ST	Georgetown Police	5/26/2021 4:38 AM
\$	LARCENY/FROM BUILDING		23700 BLOCK S DUPONT BLVD	Delaware State Police	5/25/2021 4:39 PM
	INTIMIDATION/RECKLESS ENDANGER/TERRORISTIC THREAT/HARASSMENT/OTHER ASSAULTS/NON-AGGRAVATED	8121002131	300 BLOCK SW W. MARKET ST	Georgetown Police	5/25/2021 2:52 PM
~	BURGLARY/NO FORCED ENTRY/NONRESIDENCE		22400 BLOCK W LEWES GEORGETOWN HWY	Delaware State Police	5/24/2021 6:35 PM
	DISORDERLY CONDUCT/UNRELATED TO LIQUOR	8121002061	1200 BLOCK DUNBARTON	Georgetown Police	5/21/2021 7:58 PM
(INTIMIDATION/RECKLESS ENDANGER/TERRORISTIC THREAT/HARASSMENT/OTHER ASSAULTS/NON-AGGRAVATED	8121002050	300 BLOCK W WEST WAY	Georgetown Police	5/21/2021 9:09 AM
\$	LARCENY/SHOPLIFTING	8121001908	BEDFORD E ST & VAUGHN RD	Georgetown Police	5/11/2021 5:51 PM
\$	LARCENY/FROM BUILDING	8121001868	20800 BLOCK N DUPONT BLVD	Georgetown Police	5/9/2021 9:10 AM
	DISORDERLY CONDUCT/UNRELATED TO LIQUOR	8121001855	BURGER KING E RD & DUPONT BLVD	Georgetown Police	5/8/2021 2:42 PM
	DISTURBING THE PEACE/PUBLIC NUISANCE	8121001808	000 BLOCK GEORGETOWN PLAZA PLZ	Georgetown Police	5/5/2021 4:20 PM
(*)	OFFENSIVE TOUCHING/OTHER ASSAULTS/NON-AGGRAVATED		21200 BLOCK E O DAY DR	Delaware State Police	5/3/2021 12:22 PM
\$	LARCENY/SHOPLIFTING	8121001669	000 BLOCK GEORGETOWN PLZ	Georgetown Police	4/27/2021 2:27 PM
\$	LARCENY/FROM BUILDING	8121001652	000 BLOCK COLLEGE PARK	Georgetown Police	4/26/2021 4:45 PM
	LARCENY/FROM VEHICLE/NOT ATTACHED		RACOON DITCH NE RD & DAVIS RD	Delaware State Police	4/25/2021 6:46 PM
Ø	BURGLARY/FORCED ENTRY/RESIDENCE		18000 BLOCK E SEASHORE HWY	Delaware State Police	4/23/2021 3:23 PM
\$	LARCENY/SHOPLIFTING	8121001605	000 BLOCK E COLLEGE PARK LA	Georgetown Police	4/23/2021 3:07 PM

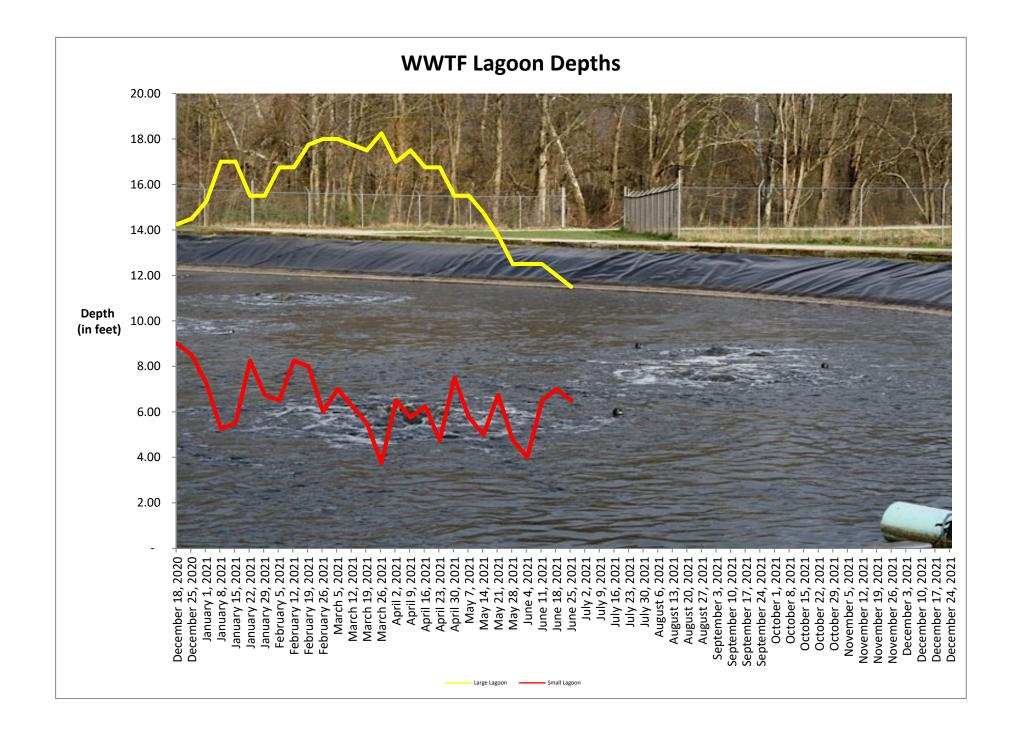
Туре	Description	Incident #	Location	Agency	Date
	BURGLARY/NO FORCED ENTRY/RESIDENCE		16900 BLOCK SEASHORE HWY	Delaware State Police	4/23/2021 10:42 AM
6	DAMAGE/PRIVATE PROPERTY		22600 BLOCK W LEWES GEORGETOWN HWY	Delaware State Police	4/22/2021 10:05 PM
	BURGLARY/NO FORCED ENTRY/NONRESIDENCE		21000 BLOCK E FARM	Delaware State Police	4/22/2021 9:38 PM
B	DRIVING UNDER THE INFLUENCE/DRUGS	8121001548	DUPONT S BLVD & EDWARD ST	Georgetown Police	4/20/2021 1:56 AM
A	THEFT/OTHER MOTOR VEHICLE		22700 BLOCK W ASBURY RD	Delaware State Police	4/16/2021 10:32 AM
\$	LARCENY/FROM BUILDING	8121001366	000 BLOCK E COLLEGE PARK LA	Georgetown Police	4/5/2021 3:37 PM
7	POSSESSION OF WEAPON		BIDEN W AVE & CARMEAN WAY	Delaware State Police	3/29/2021 2:30 PM
(INTIMIDATION/RECKLESS ENDANGER/TERRORISTIC THREAT/HARASSMENT/OTHER ASSAULTS/NON-AGGRAVATED		20000 BLOCK NE DONOVANS RD	Delaware State Police	3/21/2021 9:06 PM
0	DAMAGE/PRIVATE PROPERTY		21100 BLOCK W WOODS LA	Delaware State Police	3/12/2021 8:39 PM
\$	LARCENY/FROM BUILDING	8121000931	100 BLOCK CHARLES WAY	Georgetown Police	3/7/2021 11:16 PM
\$	LARCENY/FROM BUILDING	8121000849	000 BLOCK W JACQUELINE DR	Georgetown Police	3/1/2021 1:30 AM
B	DRIVING UNDER THE INFLUENCE/LIQUOR		21700 BLOCK SE ZOAR RD	Delaware State Police	2/26/2021 4:18 PM
\$	LARCENY/FROM BUILDING		22900 BLOCK NW CEDAR LA	Delaware State Police	2/17/2021 3:58 PM
E	DRIVING UNDER THE INFLUENCE/LIQUOR		WOOD BRANCH E RD & CEDAR LA	Delaware State Police	2/10/2021 5:13 PM
\$	LARCENY/FROM ALL OTHER YARDS		22600 BLOCK SE CEDAR LA	Delaware State Police	1/20/2021 12:44 PM
(VEHICULAR ASSAULT/NO INTENT/OTHER ASSAULTS/NON- AGGRAVATED		SAND HILL S RD & BRIARWOOD RD	Delaware State Police	1/9/2021 8:38 PM

Georgetown Police Department Crime Data June 18, 2021 - June 24, 2021

PART I OFFENSES Complaints Arrest							
Offense_Order	Crime_Categ	Weekly	YTD	Weekly	YTD		
A03	Kidnap	0	0	0	0		
A04	Rape	0	4	0	3		
A06	Robbery	0	5	0	1		
A07	Assault/Aggravated	1	15	1	13		
A08	Burglary	0	5	0	3		
A09	Theft	1	91	0	53		
A10	Theft/Auto	0	2	0	1		
A12	All Other	0	7	0	4		
PART I OFFEN	ISES	2	129	1	78		
PART II OFFENSES							
Offense_Order	Crime_Categ	Weekly	YTD	Weekly	YTD		
A13	Other Assaults	2	70	2	57		
A15	Criminal Mischief	0	26	0	18		
A16	Weapons	0	12	0	12		
A17	Other Sex Offenses	0	1	0	1		
A19	Drugs	0	53	0	53		
A20	Noise/Disorderly Premise	0	56	0	10		
A21	Trespass	0	28	0	24		
A22	Disorderly Conduct	1	66	0	49		
A23	Other	14	723	3	269		
PART II OFFE	NSES	17	1035	5	493		
PART III O	FFENSES						
Offense_Order	Crime_Categ	Weekly	YTD	Weekly	YTD		

Offense_Order	Crime_Categ	Weekly	YTD	Weekly	YTD
A24	Alarm	6	159	0	0
A25	Animal Control	0	5	0	0
A26	Recovered Property	0	23	0	18
A27	Service	22	754	0	2
A28	Suspicious Per/Veh	3	191	0	2
PART III OFF	ENSES	31	1132	0	22
Total		50	2296	6	593





= GEORGETOWN = COMMUNITY CLEANUP

Saturday, June 26th 8^{am}-12^{pm} For more information, scan the

For more information, scan the code or check out www.georgetownde.community







